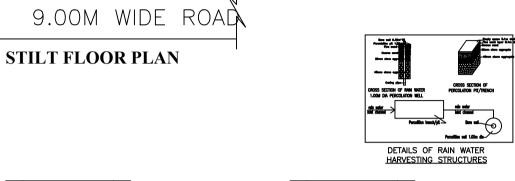
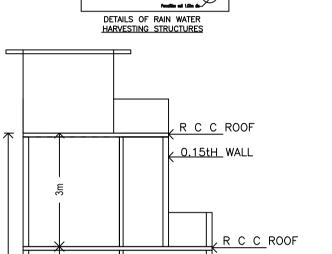
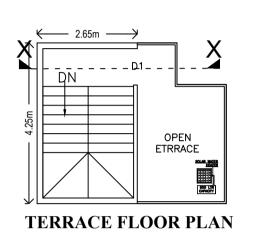


FIRST FLOOR PLAN

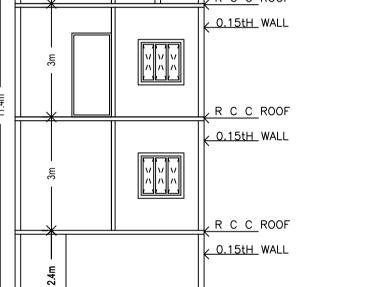




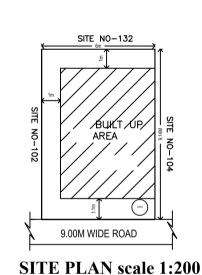
GROUND FLOOR PLAN



SECOND FLOOR PLAN



SECTION @ X-X



ELEVATION

Block :AA (BB)

Floor Name	Total Built Up Area (Sq.mt.)	Deductions (Area in Sq.mt.)		Proposed FAR Area (Sq.mt.)	Total FAR Area (Sq.mt.)	Tnmt (No.)	
	Alea (Sq.IIII.)	StairCase	Parking	Resi.	(Sq.IIII.)		
Terrace Floor	11.26	11.26	0.00	0.00	0.00	00	
Second Floor	19.82	0.00	0.00	19.82	19.82	00	
First Floor	35.20	0.00	0.00	35.20	35.20	01	
Ground Floor	35.20	0.00	0.00	35.20	35.20	01	
Stilt Floor	35.20	0.00	29.86	0.00	5.34	00	
Total:	136.68	11.26	29.86	90.22	95.56	02	
Total Number of Same Blocks :	1						
Total:	136.68	11.26	29.86	90.22	95.56	02	

SCHEDULE OF JOINERY:

BLOCK NAME	NAME	LENGTH		NOS	
AA (BB)	D2	0.76	2.10	02	
AA (BB)	D1	0.90	2.10	03	
AA (BB)	ED	1.06	2.10	02	

SCHEDULE OF JOINERY:

L						
	BLOCK NAME	NAME	LENGTH	HEIGHT	NOS	
	AA (BB)	V	1.00	2.00	02	
	AA (BB)	W	1.50	2.10	05	
	AA (BB)	W	2.46	2.10	02	

UnitBUA Table for Block :AA (BB)

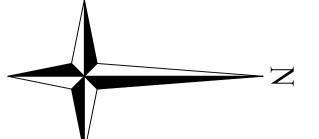
FLOOR	Name	UnitBUA Type	UnitBUA Area	Carpet Area	No. of Rooms	No. of Tenement	
GROUND FLOOR PLAN	SPLIT 1	FLAT	21.30	21.30	3	1	
FIRST FLOOR PLAN	SPLIT 2	FLAT	27.57	27.57	3	1	
SECOND FLOOR PLAN	N SPLIT 2 FLAT		0.00	0.00	1	0	
Total:	-	-	48.87	48.87	7	2	
User-1							

Parking Check (Table 7b)

Vehicle Type	Re	eqd.	Achieved		
verilole Type	No.	Area (Sq.mt.)	No.	Area (Sq.mt.)	
Car	-	-	1	13.75 13.75	
Total Car	-	-	1		
Other Parking	-	-	-	16.11	
Total		0.00	29.8		

FAR &Tenement Details

Block	No. of Same Bldg	Total Built Up Area (Sq.mt.)	Deductions (Area in Sq.mt.) StairCase Parking		Proposed FAR Area (Sq.mt.) Resi.	Total FAR Area (Sq.mt.)	Tnmt (No.)
AA (BB)	1	136.68	11.26	29.86	90.22	95.56	02
Grand Total:	1	136.68	11.26	29.86	90.22	95.56	2.00



Approval Condition:

This Plan Sanction is issued subject to the following conditions:

1. Sanction is accorded for the Residential Building at 103, JNANABHARATHI , VALAGERAHALLI,1ST BLOCK, Bangalore.

a). Consist of 1Stilt + 1Ground + 2 only. 2. Sanction is accorded for Residential use only. The use of the building shall not be deviated to any

3.29.86 area reserved for car parking shall not be converted for any other purpose. 4. Development charges towards increasing the capacity of water supply, sanitary and power main

has to be paid to BWSSB and BESCOM if any. 5.Necessary ducts for running telephone cables, cubicles at ground level for postal services & space

for dumping garbage within the premises shall be provided. 6. The applicant shall INSURE all workmen involved in the construction work against any accident

/ untoward incidents arising during the time of construction.

7. The applicant shall not stock any building materials / debris on footpath or on roads or on drains.

The debris shall be removed and transported to near by dumping yard.

8. The applicant shall maintain during construction such barricading as considered necessary to prevent dust, debris & other materials endangering the safety of people / structures etc. in

& around the site. 9. The applicant shall plant at least two trees in the premises.

10.Permission shall be obtained from forest department for cutting trees before the commencement of the work.

11.License and approved plans shall be posted in a conspicuous place of the licensed premises. The building license and the copies of sanctioned plans with specifications shall be mounted on a frame and displayed and they shall be made available during inspections.

12.If any owner / builder contravenes the provisions of Building Bye-laws and rules in force, the Architect / Engineer / Supervisor will be informed by the Authority in the first instance, warned in the second instance and cancel the registration if the same is repeated for the third time.

13. Technical personnel, applicant or owner as the case may be shall strictly adhere to the duties and responsibilities specified in Schedule - IV (Bye-law No. 3.6) under sub section IV-8 (e) to (k). 14. The building shall be constructed under the supervision of a registered structural engineer. 15.On completion of foundation or footings before erection of walls on the foundation and in the case of columnar structure before erecting the columns "COMMENCEMENT CERTIFICATE" shall be obtained.

16.Drinking water supplied by BWSSB should not be used for the construction activity of the building. 17. The applicant shall ensure that the Rain Water Harvesting Structures are provided & maintained in good repair for storage of water for non potable purposes or recharge of ground water at all times having a minimum total capacity mentioned in the Bye-law 32(a).

18.If any owner / builder contravenes the provisions of Building Bye-laws and rules in force, the authority will inform the same to the concerned registered Architect / Engineers / Supervisor in the first instance, warn in the second instance and cancel the registration of the professional if the same is repeated for the third time.

19. The Builder / Contractor / Professional responsible for supervision of work shall not shall not materially and structurally deviate the construction from the sanctioned plan, without previous approval of the authority. They shall explain to the owner s about the risk involved in contravention of the provisions of the Act, Rules, Bye-laws, Zoning Regulations, Standing Orders and Policy Orders of

20.In case of any false information, misrepresentation of facts, or pending court cases, the plan sanction is deemed cancelled.

Special Condition as per Labour Department of Government of Karnataka vide ADDENDUM (HosadaagiHoodike) Letter No. LD/95/LET/2013, dated: 01-04-2013:

Applicant / Builder / Owner / Contractor and the construction workers working in the construction site with the "Karnataka Building and Other Construction workers Welfare Board"should be strictly adhered to

2. The Applicant / Builder / Owner / Contractor should submit the Registration of establishment and list of construction workers engaged at the time of issue of Commencement Certificate. A copy of the same shall also be submitted to the concerned local Engineer in order to inspect the establishment and ensure the registration of establishment and workers working at construction site or work place. 3. The Applicant / Builder / Owner / Contractor shall also inform the changes if any of the list of

4.At any point of time No Applicant / Builder / Owner / Contractor shall engage a construction worker in his site or work place who is not registered with the "Karnataka Building and Other Construction

Note:

1.Accommodation shall be provided for setting up of schools for imparting education to the children o f construction workers in the labour camps / construction sites.

2.List of children of workers shall be furnished by the builder / contractor to the Labour Department which is mandatory.

3. Employment of child labour in the construction activities strictly prohibited. 4. Obtaining NOC from the Labour Department before commencing the construction work is a must.

5.BBMP will not be responsible for any dispute that may arise in respect of property in question. 6.In case if the documents submitted in respect of property in question is found to be false or


fabricated, the plan sanctioned stands cancelled automatically and legal action will be initiated.

The plans are approved in accordance with the acceptance for approval by the Assistant Director of town planning (RR NAGAR) on date:20/01/2020 vide lp number: BBMP/Ad.Com./RJH/2015/19-20 to terms and conditions laid down along with this building plan approval.

Validity of this approval is two years from the date of issue.

ASSISTANT DIRECTOR OF TOWN PLANNING (RR NAGAR)

BHRUHAT BENGALURU MAHANAGARA PALIKE



COLOR INDEX

ABUTTING ROAD PROPOSED WORK (COVERAGE AREA) EXISTING (To be retained)

EXISTING (To be demolished)



AREA STATEMENT (BBMP)	VERSION NO.: 1.0.11				
· ,	VERSION DATE: 01/11/2018	VERSION DATE: 01/11/2018			
PROJECT DETAIL:					
Authority: BBMP	Plot Use: Residential				
Inward_No: BBMP/Ad.Com./RJH/2015/19-20	Plot SubUse: Plotted Resi development	t			
Application Type: Suvarna Parvangi	Land Use Zone: Residential (Main)				
Proposal Type: Building Permission	Plot/Sub Plot No.: 103				
Nature of Sanction: New	Khata No. (As per Khata Extract): 103/1				
Location: Ring-III	Locality / Street of the property: JNANA BLOCK	BHARATHI, VALAGERAHALLI,1ST			
Building Line Specified as per Z.R: NA					
Zone: Rajarajeshwarinagar					
Ward: Ward-130					
Planning District: 301-Kengeri					
AREA DETAILS:		SQ.MT.			
AREA OF PLOT (Minimum)	(A)	54.84			
NET AREA OF PLOT	(A-Deductions)	54.84			
COVERAGE CHECK					
Permissible Coverage a	rea (75.00 %)	41.13			
Proposed Coverage Are	,	35.20			
Achieved Net coverage	area (64.19 %)	35.20			
Balance coverage area	left (10.81 %)	5.93			
FAR CHECK					
Permissible F.A.R. as p	er zoning regulation 2015 (1.75)	95.97			
	Ring I and II (for amalgamated plot -)	0.00			
Allowable TDR Area (60	,	0.00			
Premium FAR for Plot w	. , ,	0.00			
Total Perm. FAR area (,	95.97			
Residential FAR (94.41)	%)	90.22			
Proposed FAR Area		95.56			
Achieved Net FAR Area	(1.74)	95.56			
Balance FAR Area (0.0	1)	0.41			
BUILT UP AREA CHECK					
Proposed BuiltUp Area		136.68			
Achieved BuiltUp Area		136.68			

Approval Date: 01/20/2020 1:22:39 PM

Payment Details

Sr No.	Challan Number	Receipt Number	Amount (INR)	Payment Mode	Transaction Number	Payment Date	Remark
1	BBMP/34126/CH/19-20	BBMP/34126/CH/19-20	615	Online	9638662529	01/08/2020 4:17:15 PM	•
	No.	Head			Amount (INR)	Remark	
	1	Scrutiny Fee			615	-	

Block USE/SUBUSE Details

Block Name	Block Name Block Use		Block Structure	Block Land Use Category
AA (BB)	AA (BB) Residential		Bldg upto 11.5 mt. Ht.	R

Required Parking(Table 7a)

Block Name	Туре	SubUse	Area (Sq.mt.)	Units		Car		
				Reqd.	Prop.	Reqd./Unit	Reqd.	Prop.
	Total ·		_	_	_	_	0	1

OWNER / GPA HOLDER'S SIGNATURE

OWNER'S ADDRESS WITH ID NUMBER & CONTACT NUMBER: Smt.S.LATHA., Sri.A.D.SURESH BABU. AADHAAR NO-6312 0633 8226 S/O.M DAMODARAM

s. Lathal. K KANDRIGA, PATHAPALEM, Carolina m CHITTOOR

ARCHITECT/ENGINEER /SUPERVISOR 'S SIGNATURE MALLU MADHUSUDHAN REDDY #2, LEVEL 2, SB COMPLEX, NEXT TO IYER S MAIN ROAD, MATHIKERE. BCC/BL-3.6/E-4003/2014-15

PROJECT TITLE:

THE PLAN OF THE PROPOSED RESIDENTIAL BUILDING ATSITE NO-103,KATHA NO-103/103/103,JNANABHARATHI,VALAGERAHALLI,1ST BLOCK, BANGALORE, WARD NO- 130.

DRAWING TITLE: 1183975464-01-01-2020 07-04-29\$ \$LATHA

S AND A D SURESH SHEET NO: BABU 20X30 SGFS 2K